

Going Deeper With Advanced Underground Mapping

Erich Metzger

Sr. Director of Strategic Development

Charge

Caroline Ang Wright

Head of Marketing

Exodigo



CHARGE









450

People Employed

\$5K-\$60M

Small projects to major EPC (Engineer, Procure, Construct) programs

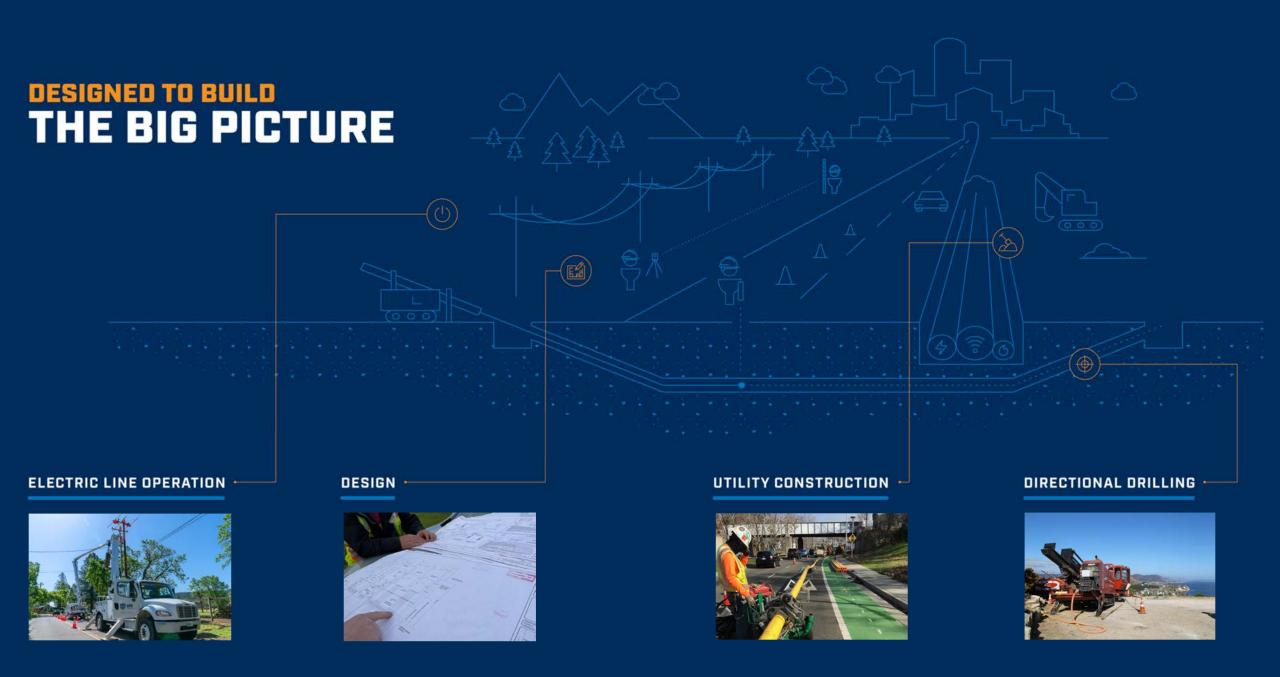
DVBE

Disabled Veterans Business Enterprise (California)

A, C36 and C10

Licensed Contractor







UNDERGROUND RISK MANAGEMENT

The cost of unmarked, mismarked, and late/no marks

"I AM WORRIED ABOUT MY TEAM'S SAFETY. I DON'T WANT ANY INJURIES."

 "IF THIS PROJECT GETS DELAYED, WE ARE GOING TO HAVE TO RESCHEDULE OTHERS."

"WITH LABOR SHORTAGES, JOBS ARE TAKING LONGER THAN EXPECTED." **TOP OF MIND**

"RUNNING OUR
EXCAVATORS IS A
HUGE COST FOR US.
WE HAVE TO CUT
DOWN."

"THIS OWNER IS AN IMPORTANT CLIENT. WE HAVE TO GET THIS PROJECT DONE SMOOTHLY." "IDLE TIME ON JOB-SITES IS WASTED MONEY, AND WE CAN'T AFFORD IT."



SANTA ROSA MOBILE HOME PARK, MARCH 2022

- NO EXISTING RECORDS ON THIS PRIVATE DEVELOPMENT
- CHARGE HIRED EXODIGO AND A PREMIUM LOCATOR FOR A HEAD-TO-HEAD TEST
- CHARGE WAS ABLE TO REDESIGN THE PROJECT TO PREVENT UTILITY STRIKES, DELAYS, AND FURTHER REDESIGNS

2X MORE LINES FOUND

5 UTILITY
STRIKES
AVOIDED

50% REDUCTION IN POTHOLES

SIGNAL PROCESSING & ARTIFICIAL INTELLIGENCE

Solving the underground with technology

We serve customers across transportation, energy, utilities, and construction

EXODIGO COFOUNDED BY FORMER ISRAELI INTELLIGENCE OFFICERS

Early Israeli customers include national providers for electric utilities and mass transit

EXODIGO OPENS US OPERATIONS AND RAISES \$29M IN INITIAL SEED FUNDING

Early US customers include Charge, Caltrans, PG&E, Florida Power & Light, and National Grid

EXODIGO EXPANDS TO EUROPE AND CLOSES SEED ROUND AT \$41M

Early UK and French customers include Colas Rail, Vinci Construction, and TotalEnergies



2021



2022





2023

A COMPLETELY NEW APPROACH

The opposite of "follow the line"

We start with a blank slate and locate all subsurface assets in the scan area




SYSTEMATIC SCANNING

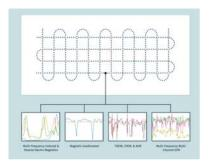
We scan in an overlapping snake pattern to cover the area fully.



By fusing data from all sensors into one dataset, we form the basis for our maps.



END



DATA ACQUISITION

We use multiple sensors of different types to create the most complete datasets available on the underground.



AI-POWERED MAP CREATION

Using AI and advanced geophysics, we create maps more efficiently and accurately than any premium locator.

THE DIFFERENTIATOR: MULTI-SENSING FUSION + AI

Imagine doing a CT scan, ultrasound, and MRI all at once

We do this for the underground

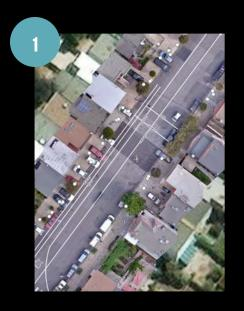




VALLEJO MOBILE HOME PARK, MARCH 2023

- CHALLENGING TERRAIN SPURRED PRODUCT DEVELOPMENT
- CHARGE AND EXODIGO PARTNERED TO REFINE FIELD APPLICATION OF DIGITAL DATA
- FOR NOW, MARKS ON THE GROUND ARE STILL REQUIRED, BUT WE ARE TESTING VGIS AND AUGMENTED REALITY SOFTWARE TO ONE DAY ELIMINATE WHITELINING

MOVING TOWARDS REAL-TIME DIGITAL DISPLAYS OF PHYSICAL DATA FOR ASSET MAPPING









UTILITIES

EXODIGO'S CORE PRODUCT DETECTS UNDERGROUND UTILITIES

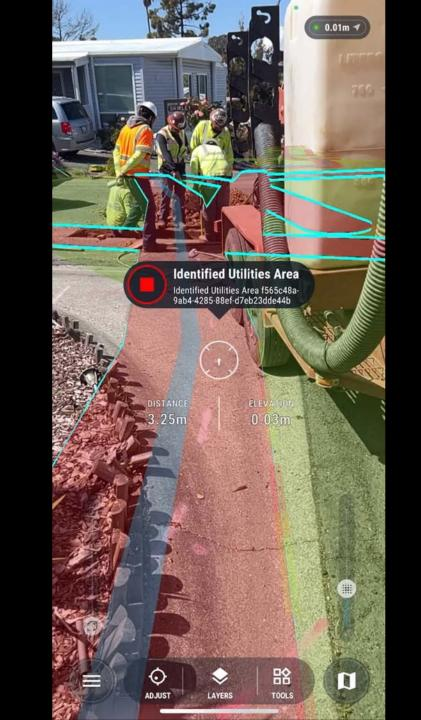
- EXOINFO: BEST AVAILABLE AUTOMATED REMOTE RESEARCH
- GREEN CORRIDOR EXOMAP: MULTI-SENSING SCAN
- UNDERGROUND NETWORK EXOMAP: MULTI-SENSING SCAN WITH IDENTITIES AND PROPERTIES
- UNDERGROUND SERVICE PLAN: MULTI-SENSING SCAN WITH IDENTITIES, PROPERTIES, AND SUE-CERTIFIED SERVICES

MAPS FOR EVERY STAGE OF THE PROJECT

OUR AI IS LEARNING CONTINUALLY FROM DOZENS OF SITES AROUND THE WORLD

SAMPLING EVERY 1 CM OF SCANNING

~500 GB OF DATA PER ACRE



SCHEDULE

REDUCE DELAYS AND REDESIGN TIME BY MITIGATING UNDERGROUND RISKS

SAVINGS

AVOID EXPENSIVE UTILITY STRIKES, EXPLORATORY DIGGING, AND CHANGE ORDERS

SAFETY

KEEP CREWS SAFE BY DIGGING ONLY IN UTILITY FREE ZONES

SUSTAINABILITY

MINIMIZE USE OF HIGHLY POLLUTIVE EQUIPMENT, AND POTHOLE ONLY WHERE NECESSARY

LAUNCHING FALL 2023

GEOTECH

EXODIGO'S NEW PRODUCT IDENTIFIES CRITICAL SOIL CONDITIONS AND PROPERTIES

- 1 SHALLOW BEDROCK FOR UTILITY DESIGN
- DEPTH OF CHANGING SOIL AND ROCK LAYERS FOR FOUNDATION DESIGN
- 3 DEPTH AND GEOMETRY OF VOIDS FOR VOID AVOIDANCE

EXODIGO OPERATIONS ROADMAP

1

Full service (cart, drone)

2

Full service (cart, drone, backpack, trailer)

Self-service for selected projects (drone) drone, backpack, trailer)

Full service (cart,

Self-service for selected projects (cart, drone, backpack, trailer)

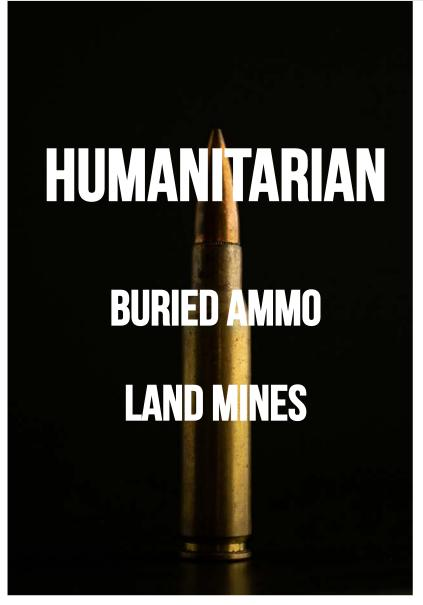
2023 2024 2025

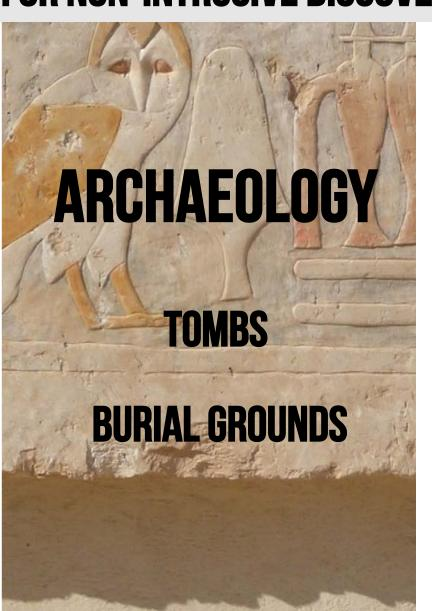
OUR VISION

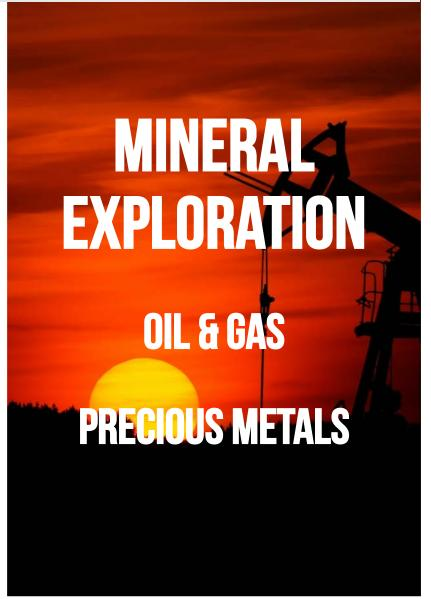
ACCURATE UNDERGROUND DATA FOR EVERY PROJECT AT EVERY BUDGET

- LARGE INFRASTRUCTURE PROJECTS AT FEASIBILITY / DESIGN
- SMALLER PROJECT AT FEASIBILITY / DESIGN ± LARGE PROJECTS IN CONSTRUCTION
- 3 SOLUTIONS FOR ALL SIZES AND PHASES OF PROJECTS

THE POSSIBILITIES FOR NON-INTRUSIVE DISCOVERY ARE ENDLESS...









HILTON UNION SQUARE SAN FRANCISCO

